

Notices to Mariners, SWEDEN Swedish Maritime Administration



Areas in Swedish Notices to Mariners



NtM-Editorial office
Swedish Maritime Administration
601 78 Norrköping

Sweden
Tel: 0771 630 605
E-mail: ufs@sjofartsverket.se

Publisher:
Hydrographer Patrik Wiberg

ANNOUNCEMENTS

No Announcements in this booklet.

NOTICES

Areas without notices in this booklet

Bay of Bothnia
Gulf of Finland
Gulf of Riga
South-Eastern Baltic
South-Western Baltic
The Sound
The Belts
Kattegat
Lake Vänern and Trollhätte Canal
Inshore waters
not area bound

The Quark

*** 18179 (T)**

Chart: 4, 42, 429, 5, 512

Sweden. The Quark. TSS in Norra Kvarken. Buoyage withdrawn for the winter. 2023 - 2024.

Time: Until spring of 2024.

The following buoys in the traffic separation scheme 'TSS in Norra Kvarken' have been withdrawn for the winter and been replaced with a virtual AIS-ATON.

East cardinal light buoy, Odelgrund	a)	63-25,53N	020-33,93E
North cardinal light buoy, Östra Kvarken	b)	63-32,89N	020-51,03E

Bsp Bottenhavet N 2019/s33, s34, s35

Sea of Bothnia

*** 18093**

Chart: 524

Sweden. Sea of Bothnia. Sundsvall. Alnöundet. Submarine cable.

Insert	submarine power cable between a) - b)	a)	62-25,645N	017-23,510E
		b)	62-25,525N	017-24,260E

Bsp Bottenhavet N 2019/s08, Bsp Bottenhavet S 2019/s08, Bsp Bottenhavet S 2023/s08

Midnet. Publ. 13 Dec 2023

Sea of Åland and Archipelago Sea

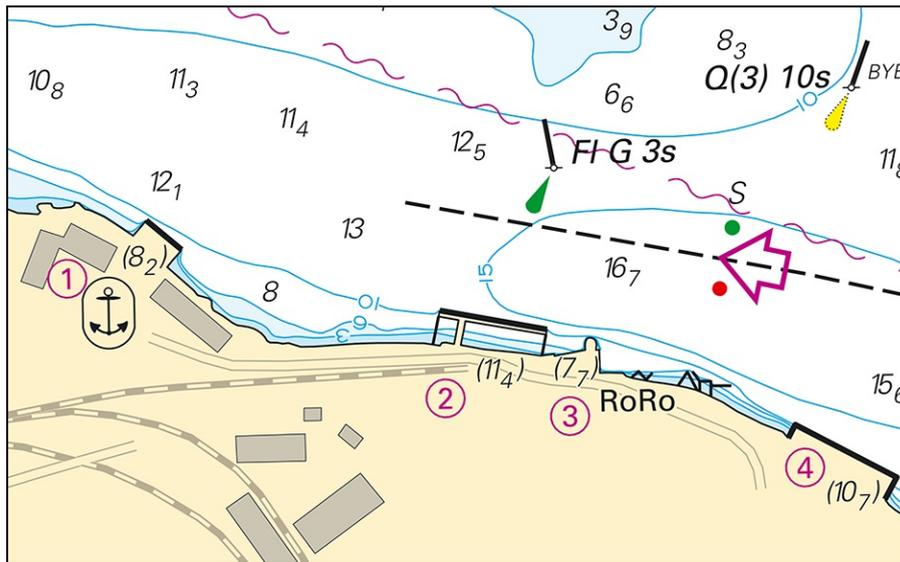
*** 18147**

Chart: 536

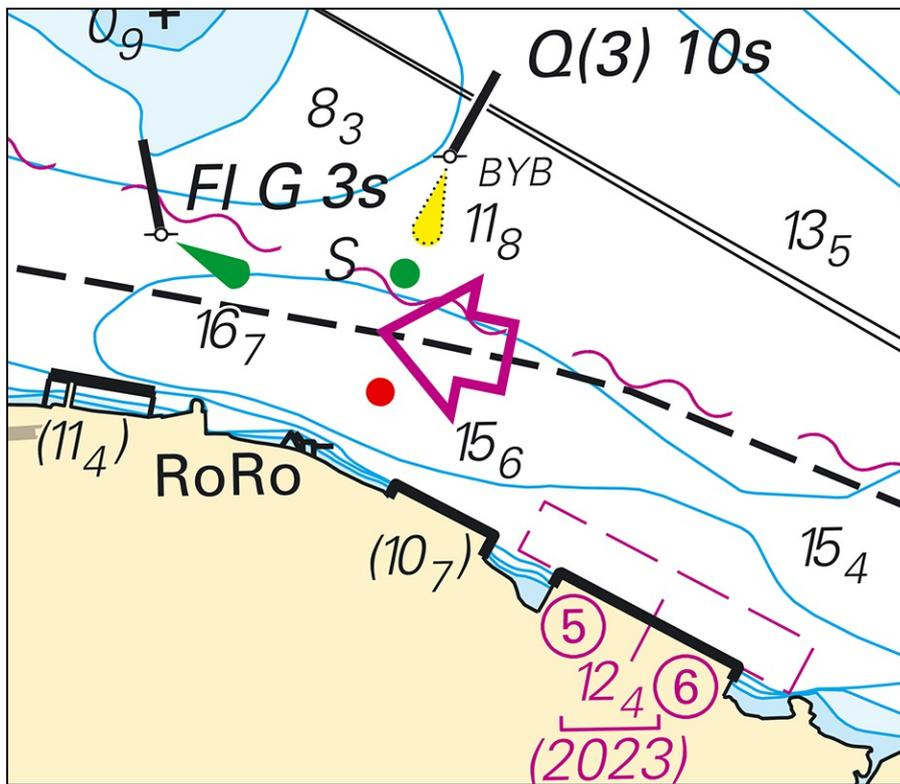
Sweden. Sea of Åland and Archipelago Sea. Hargshamn. Designation of berths.

Insert	Designation of berth "1"	a)	60-10,230N	018-28,530E
Insert	Designation of berth "2"	b)	60-10,170N	018-28,880E
Insert	Designation of berth "3"	c)	60-10,160N	018-29,000E
Insert	Designation of berth "4"	d)	60-10,130N	018-29,220E
Insert	Designation of berth "5"	e)	60-10,080N	018-29,380E
Insert	Designation of berth "6"	f)	60-10,050N	018-29,490E

Bsp Stockholm N 2022/s61



Hargshamn



Hargshamn

Northern Baltic

* 18084 (T)

Chart: 6181

Sweden. Northern Baltic. Lake Mälaren and Södertälje Canal. Södertälje kanal and lock. Fairway partly closed January 1 - December 31, 2024.

Time: Jan 1 - Dec 31, 2024. Weekdays (except holidays) between 1100 - 1900 LT.

The fairway through Södertälje kanal and lock is closed for vessels exceeding any of the following: LOA 70 meters, beam 14 meters or draught 4,5 meters

The fairway is closed between positions a) and b).

Closed fairway, northern limit	a)	59-12,27N	017-37,43E	Mälarhamnen
Closed fairway, southern limit	b)	59-10,90N	017-39,38E	Igelstaviken

During above stated time the fairway at the lock ('Slussen') in Södertälje is closed for all vessels of 24 m length or above.

Södertälje lock	59-11,56N	017-37,94E
-----------------	-----------	------------

Bsp Mälaren - Hjälmarén 2020/s30, s31

*** 18136 (T)**

Chart: 6142

Sweden. Northern Baltic. NE of Stockholm. Vaxholm. Works. Restricted area.

Period of time: Tid: December 18, 2023 - June 15, 2024.

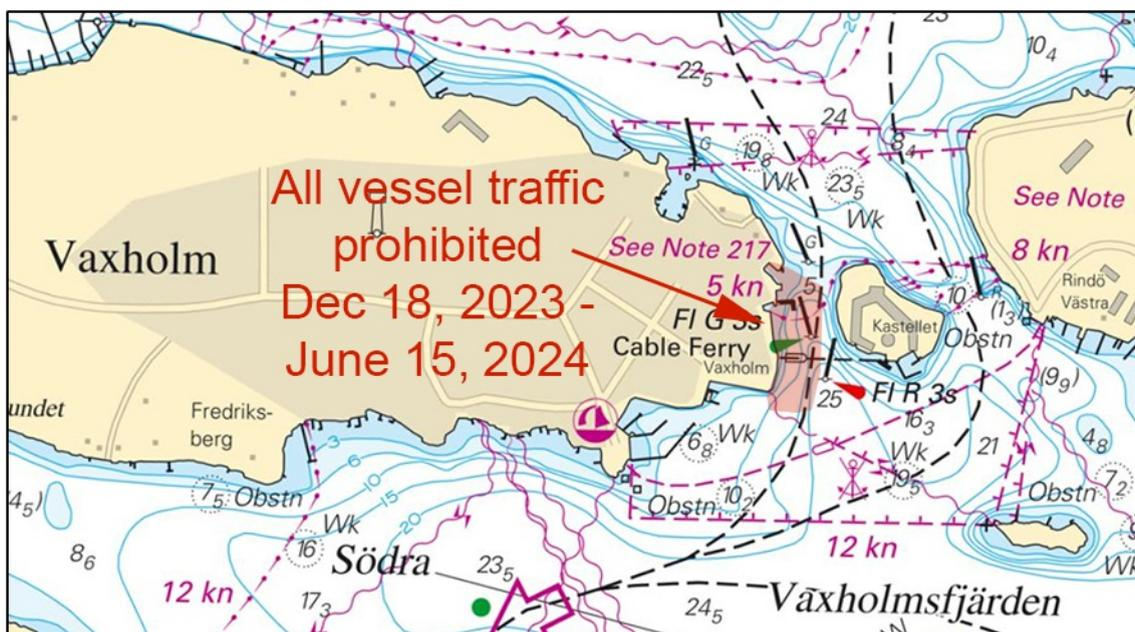
Renovation of quays in Vaxholm is ongoing during the specified period. Work is ongoing on land and from the water. Underwater work with divers may occur.

During the period, the indicated water area is canceled for all vessels apart from work vessels and other shipping that need to traffic the area due to the works. The area is demarcated by special purpose light spar buoys and floating bilges.

Contact, site manager Peab: +46 (0)76-544 10 88.

Restricted area, approx. northern point	a)	59-24,2N	018-21,4E
Restricted area, approx. eastern point	b)	59-24,1N	018-21,4E
Restricted area, approx. southern point	c)	59-24,07N	018-21,35E
Restricted area, approx. western point	d)	59-24,1N	018-21,32E

BSP Stockholm M 2022/s14, s46, Bsp Stockholm N 2022/s42



Restricted area by Vaxholm

*** 18170****Chart: 622****Sweden. Northern Baltic. N of Valdemarsvik. Gropviken. Hindö. Sunken sailboat salvage.**Expired notices: [2023:958/17579\(T\)](#)

Salvaged sailboat	58-19,27N	016-42,73E
-------------------	-----------	------------

Not shown in ENC.

Bsp Ostkusten 2021/s40, Bsp Ostkusten 2023/s40

Söderköpings kommun. Publ. 13 Dec 2023

Lake Mälaren and Södertälje Canal

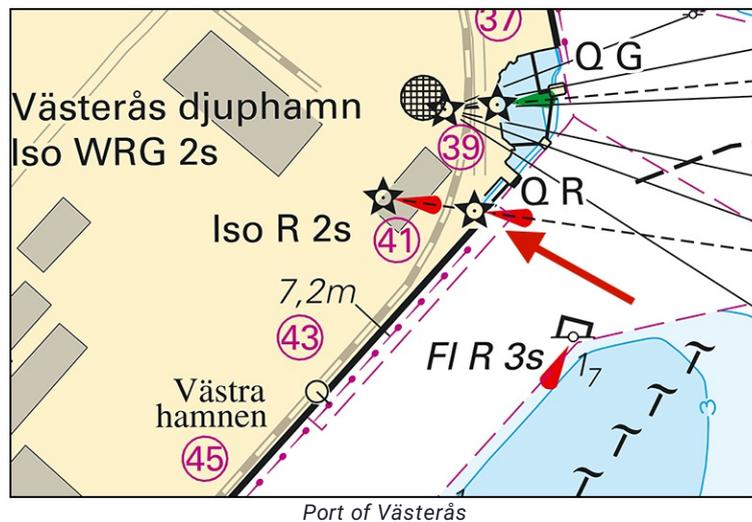
*** 18084 (T)****Chart: 6181****Sweden. Northern Baltic. Lake Mälaren and Södertälje Canal. Södertälje kanal and lock. Fairway partly closed January 1 - December 31, 2024.**

The notice is displayed in its entirety under the area Northern Baltic in the booklet.

*** 18169****Chart: 113****Sweden. Lake Mälaren and Södertälje Canal. Port of Västerås. Västra hamnen. Västerås djuphamn. Depth.**

Amend	dredged area 6,7m to dredged area 7,2m	59-35,55N	016-31,53E
--------------	--	-----------	------------

Bsp Mälaren - Hjälmaren 2020/s20, s21, s58



Sjöfartsverket. Publ. 13 Dec 2023

*** 18171 (T)****Chart: 111****Sweden. Lake Mälaren and Södertälje Canal. Stockholm. Ekerön. Lovön. Tappström. Fairway closed.**Expired notices: [2023:987/18092\(T\)](#)

The fairway at bridge 'Tappströmsbron' is closed for vessels according to information below due to the construction of a new bridge.

New bridge at 'Tappström'	59-17,58N	017-48,61E
---------------------------	-----------	------------

Details on restriction of fairway:

Nov 30 - 4 jan	0000 - 2400 LT	fairway closed for all vessels requiring a vertical clearance > 6 m // bridge will not be opened
Jan 5 - Mar 27	0000 - 2400 LT	fairway closed for all vessels

Bsp Mälaren - Hjälmarén 2020/s49

Trafikverket. Publ. 13 Dec 2023

Central Baltic*** 18063****Chart: 624, 6241, 711****Sweden. Central Baltic. Oskarshamn. Kolbergaviken. Buoyage.**

Delete	starboard hand spar buoy	a)	57-16,683N	016-28,812E
Delete	starboard hand spar buoy	b)	57-16,691N	016-28,753E
Delete	port hand spar buoy with topmark	c)	57-16,676N	016-28,753E
Delete	port hand spar buoy with topmark	d)	57-16,673N	016-28,785E
Delete	starboard hand spar buoy	e)	57-16,676N	016-28,831E

Bsp Kalmarsund 2019/s16, s41, s42, Bsp Kalmarsund 2023/s16, s41, s42

Sjöfartsverket Publ. 13 Dec 2023

Southern Baltic

*** 18135**

Chart: 74, 83, 839

Sweden. Southern Baltic. Bornholmsgattet. Bornholm. Borrbj. Submarine cable.

Insert	submarine cable between a) - f)	a)	55-10,56N	014-42,13E
		b)	55-11,04N	014-40,61E
		c)	55-17,37N	014-28,46E
		d)	55-23,42N	014-21,03E
		e)	55-24,73N	014-18,20E
		f)	55-26,15N	014-14,15E

Bsp Hanöbukten 2022/s07, Bsp Sydkusten 2020/s06, s07, s28, s29, s30

Baltic Offshore. Publ. 13 Dec 2023

*** 18174 (P)**

Chart: 74, 83, 839

Sweden. Southern Baltic. Ystad. Ystad approach. Leading lights. Leading line.

Time: January 2024

The leading lights 'Ystads övre' and 'Ystads nedre' are being rebuilt approximately 100 m west of current position.

The direction of the leading line is changed when the new lights are activated.

Planned new positions

Leading light Ystad övre Iso 4s	a)	55-25,61N	013-49,69E
Leading light Ystad nedre Iso 4s	b)	55-25,50N	013-49,56E

Adm LoL. C2450-1

Adm LoL. C2450

Bsp Sydkusten 2020/s27, s52

Sjöfartsverket. Publ. 13 Dec 2023

Skagerrak

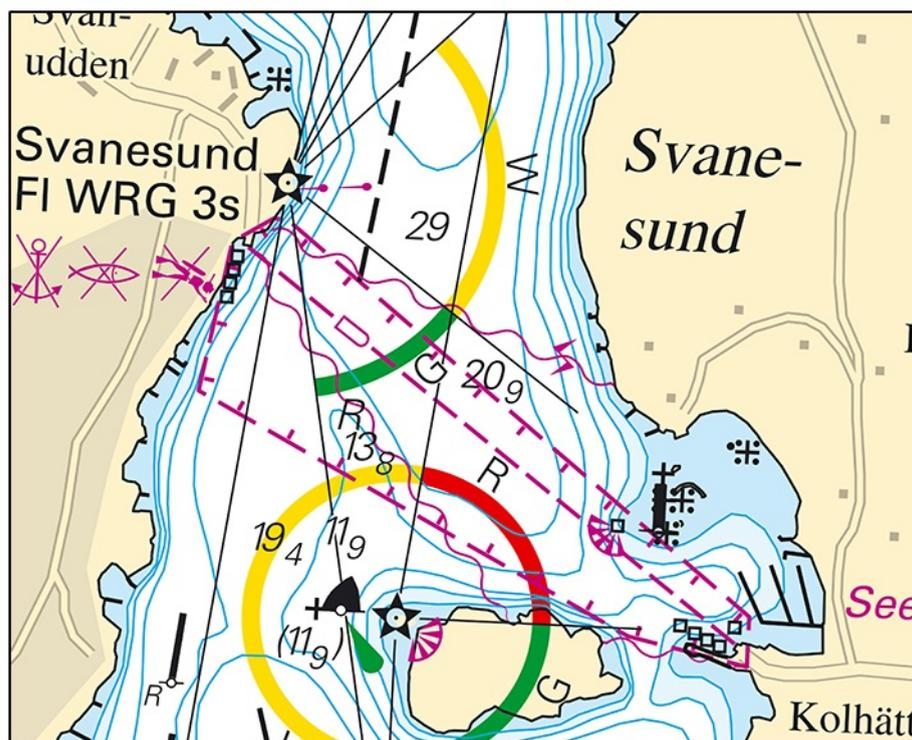
* 18125

Chart: 932

Sweden. Skagerrak. N of Stenungssund. Orust. Svanesund. Restricted area.

Insert	area where anchoring, fishing and diving is prohibited between a) - f)	a)	58-08,330N	011-49,98E
		b)	58-08,316N	011-49,933E
		c)	58-08,216N	011-49,900E
		d)	58-08,066N	011-50,450E
		e)	58-08,050N	011-50,600E
		f)	58-08,083N	011-50,600E

Bsp Västkusten N 2021/s25, s39, BSP Västkusten N 2023/s25, s39, Bsp Västkusten S 2021/s13, s63, Bsp Västkusten S 2023/s13, s63



Restricted area Svanesund.